
# Stereo and Monocular Vision Guidance for Autonomous Aerial and Ground Vehicles

PhD Candidate: Riccardo Giubilato

Supervisor: Prof. Stefano Debei



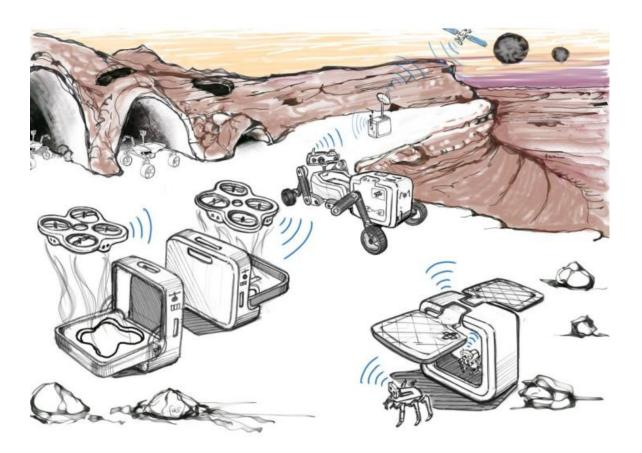


13/09/2019, Padova

# Context: Heterogeneous agents for space exploration








Artistic impression of a multi-agent exploration scenario (*image courtesy* of DLR – Robotics and Mechatronics Center)

- Robotic explorers increase the return of exploration
   missions thanks to *in-situ* operations
- Future planetary exploration involves *cooperation* between heterogeneous agents (ground + aerial)
- Ground agents can operate for prolonged sessions and carry heavy instruments for atmosphere and ground analysis
- Aerial agents can perform reconnaissance tasks and long distance scouting to detect targets of scientific interest
- Higher and more efficient coverage

### **Unmanned exploration of Mars**








(a) Opportunity



(b) Curiosity



(c) Sojourner



(d) Mockups of each rover compared

Current planetary exploration belongs to ground rovers:

- **Sojourner** (1997): wheel odometry + gyro for localization. Cameras only for scientific purposes
- MER (2004): Full on-board stereo Visual Odometry -> avoid localization drift from wheel slippage. Performed for short periods to avoid excessive CPU load
- MSL (2011): More powerful hardware allows S-VO for longer periods. 3D mapping for hazard detection. Autonomous activation of S-VO when needed.





Up to now:

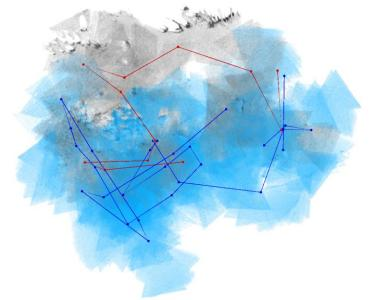
- Rovers employ stereo Visual Odometry for navigation during traverses
   -> dead-reckoning still subjected to drifts
- Global localization absent or relying on orbiters

#### First major research objective:

Development of a re-localization algorithm to perform *place recognition* and *loop closure:* 

- Targeted at ground vehicles equipped with stereo cameras
- Enables localization across multiple mapping sessions
- Allows to share exploration targets across multiple agents to maximize coverage
- Suitable for resource-constrained computing platforms and challenging natural environments





Automatically merged maps from the LRU (Lightweight Rover Unit) and LRU2 rovers on Mount Etna

# Vision-based navigation for aerial agents





Why UAVs for planetary exploration?

- Not constrained by ground traversability
- Can expand the perception range of ground vehicles
- Light vehicle by design, suitable to be deployed in swarms!

Autonomous UAV operations are challenging:


- Need real-time (10 30 Hz) high-level trajectory instructions
- Path planning requires position and velocity estimates -> Visual Odometry
- Mass+Power constraints & rad-hard hardware affect computational performances

Challenging perception systems:

- UAVs prefer *monocular* vision systems
  - Constrained resources -> hard to process high-freq stream of stereo data
  - Reduced stereo baseline -> degenerates to monocular vision



NASA Mars Helicopter Scout: first *soon-to-fly* planetary aerial explorer



NASA Mars Helicopter Scout, sensor assembly. Monocular vision setup (2° camera only for sporadic hi-res images, not used for navigation) [1]

# Vision-based navigation for aerial agents

Problem! Monocular perception loses scale information.

#### Second major research objective:

- Development of a scale-aware fast monocular Visual Odometry algorithm suitable for UAV navigation
- Traditionally scale is obtained by integrating accelerations. However:
  - Measurements of accelerations are noisy
  - IMU & monocular vision fusion is delicate. Suffers from extrinsic miscalibrations and convergence in initialization not guaranteed! [2]
- We propose to retrieve scale using low resolution range sensors
  - Direct depth measurements
  - Low power / mass sensors

Camera poses, 3D landmarks and range measurements in a correctly scaled monocular reconstruction [3]



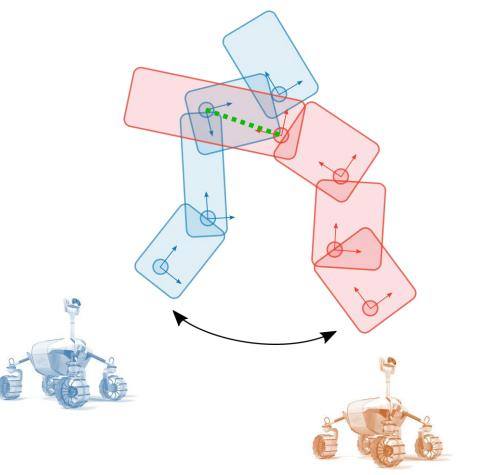




#### Relocalization on Submaps: Multi-session Mapping for Planetary Rovers Equipped with Stereo Cameras\*

- Each rover perform Stereo Visual Odometry for localization
- Map building using the *submap* paradigm: local pointclouds referred to the session origin from their local reference system

To enable multi-session mapping we propose a *fast relocalization scheme* to compute  $T_{1,2}$ 









#### Scale-aware Monocular Visual Odometry using Low Resolution Range Sensors\*

Sensor fusion between low-res range sensors and monocular vision for:

- Recovering absolute scale
- Constrain scale drift relying on background optimization

This research objective is achieved in **two steps**:

- Algorithm prototype to assess the feasibility of integrating low res sensors
  - No real-time constraints
  - Usage of a time-of-flight camera of 8x8 pixels (64 range measurements)
  - Comparison with higher accuracy / mass 2D LiDAR sensors
- «Fly-ready» monocular Visual Odometry
  - Real-time constraints (30Hz pose estimates)
  - 1D LiDAR altimeter (1 range measurement only)
  - Comparison with D-GPS ground truth

\* Chiodini S., Giubilato. R, et al. Retrieving Scale on Monocular Visual Odometry Using Low Resolution Range Sensors, in review for IEEE Transaction on Instrumentation and Measurements Chiodini S., Giubilato. R, et al. Monocular visual odometry aided by a low resolution time of flight camera, IEEE Workshop on Metrology for Aerospace, 2017

### Monocular VO + ToF fusion – General Pipeline



Overview of the pipeline:

- Inputs are monocular images and range measurements
- A *front-end* matches 2D image features (SURF) across a windows of 5 frames.
- Triangulated points are used to localize the camera for the next incoming frames
- Range measurements are associated to image features to establish scale constraints
- A window of 15 frames is processed by an optimization **back-end** which • optimizes camera positions and landmark coordinates

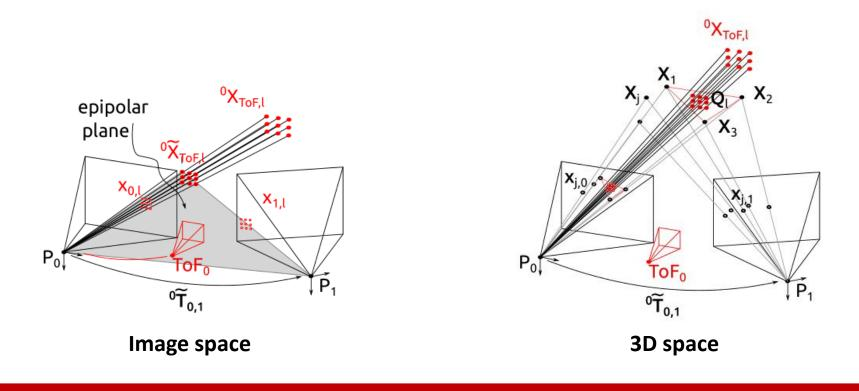
CONTENT IN REVIEW FOR PUBLICATION

# Range fusion



Range measurements are associated to visual information in 2 ways:

- On the *image space*: range measurements are *projected* in the images and tracked using *optical flow*. The triangulated point from each range feature track is compared with the range measurements, obtaining a *scale factor*
- On the *3D space*: range measurements are considered as 3D points in front of the respective cameras. Map landmarks in close proximity
  are searched for and associated. Measured depths and landmark depths establish range constraints




#### Sensor setup

The test setup comprises:

- Stereo camera (left images for monoVO, stereo for comparison)
- ToF camera (64 ranges in 8° FoV)
- 2D LiDAR (360 ranges in 180° planar FoV, for evaluation with a more precise depth sensor)
- D-GPS for outdoor ground truth





Tested with our MORPHEUS mobile robotic platform instead of an UAV -> LiDAR is 5kg!



### **Extrinsic calibration**

To refer range measurements to the camera reference frame:

*Extrinsic* calibration. Output is a 6DoF Transformation •

CONTENT IN REVIEW FOR PUBLICATION For the setup Monocular + ToF camera no published work is available. We propose a calibration pipeline:

- Observe a corner in various positions (n>6 for 6 DoF)
- Detect corner in RGB and range images
- Establish *reprojection* constraints
- Solve for  $T_{cam}^{ToF}$





# Vision-based navigation for aerial agents



#### Scale Correct Monocular Visual Odometry Using a LiDAR Altimeter\*

 Camera-Range sensor fusion approach validated in previous section

New objectives:

- Real-time implementation
- Minimalistic range setup, 1 range measurement from LiDAR altimeter
- Optimize for scale in back-end
- Multi-threaded architecture
- ROS (Robot Operating System) C++ interface
- Evaluation on ad-hoc experimental system + novel extrinsic calibration procedure



Weight / Power

Information Density

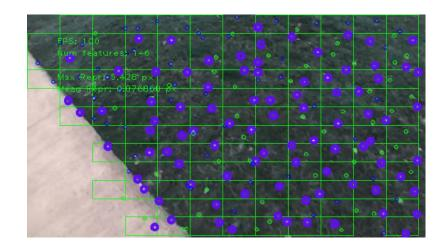
# Algorithm overview

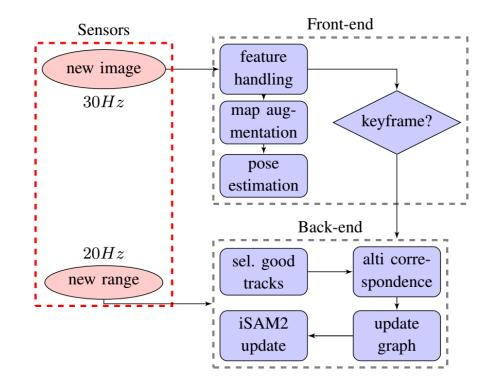
Front end:

- FAST feature detection and bucketing (strongest metric per grid cell)
- Pyramidal Lukas Kanade *optical flow* tracker instead of complex feature matching

Keyframe selection:

- Euclidean distance threshold from last KF pose
- Percentage of lost tracks
- Store most recent range measure in current KF (for back-end optimizer)







#### Scale Correct Monocular Visual Odometry Using a LiDAR Altimeter

#### University of Padova, Italy

### Range – Landmark association

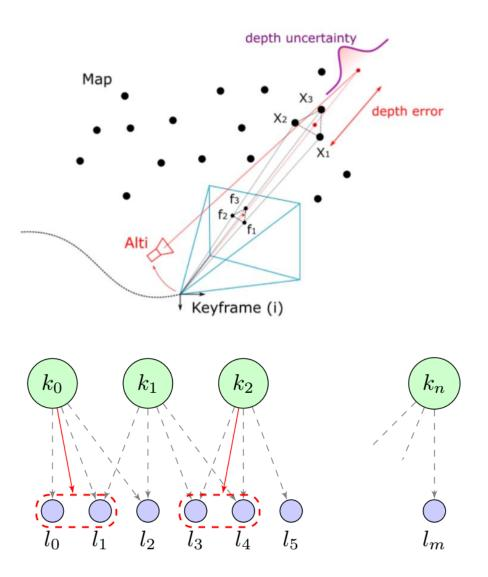
Altimeter association:

- When a keyframe is created, the range measure (3D point) is projected in the image plane
- Neighbor features are selected if nearer than a threshold
- Association established if {X1, X2, X3} are locally planar to avoid false depth constraints

Optimization backend:

- We build a factor graph using the iSAM2 smoother
- Altimeter measures constrains the neighbor landmarks depth with respect to the considered keyframe pose
- The authority of iSAM2 updates depend on the uncertainty of range measurements





#### Scale Correct Monocular Visual Odometry Using a LiDAR Altimeter

#### University of Padova, Italy





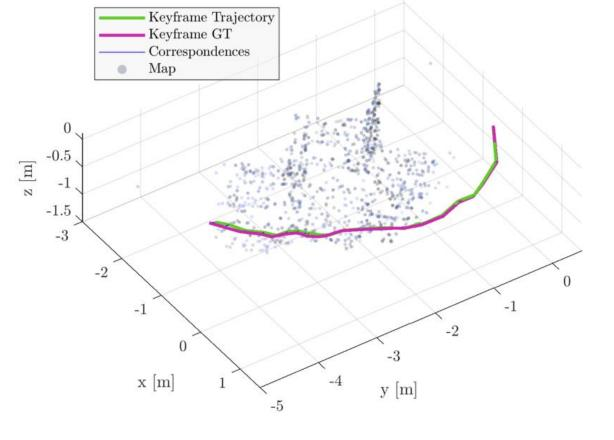
# **TUM RGB-D Dataset results**



Tests using the TUM (Technische Universitaet Munchen) Dataset:

- Keeping central pixel in the depth images for simulating altimeter measurements
- Outperforms RGBD-SLAM





#### Map and Trajectory

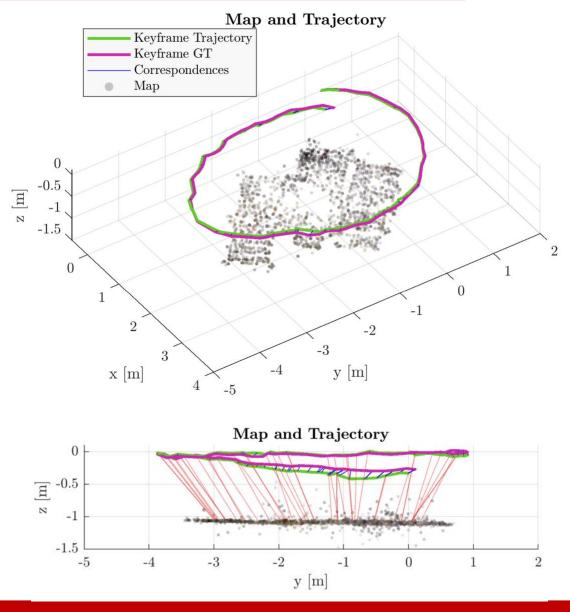
# **TUM RGB-D Dataset results**



Tests using the TUM (Technische Universitaet Munchen) Dataset:

- Comparable performances to state-of-the-art stereo and RGB-D SLAM systems!
- Outperforms RTAB-MAP







Tested in outdoor scenarios with custom experimental setup. 3 Sequences with different motion types:

- Hovering
- Closed loop
- Landing

CONTENT IN REVIEW FOR PUBLICATION



Thank you for listening! Questions?

#### **Publications**



#### Journals

- **R. Giubilato**, S. Chiodini, M. Pertile e S. Debei, «An evaluation of ROS-compatible stereo visual SLAM methods on a nVidia Jetson TX2,» *Measurement*, vol. 140, pp. 161 170, 2019.
- M. Pertile, S. Chiodini, **R. Giubilato**, M. Mazzucato, A. Valmorbida, A. Fornaser, S. Debei e E. Lorenzini, «Metrological Characterization of a Vision-Based System for Relative Pose Measurements with Fiducial Marker Mapping for Spacecrafts,» *Robotics*, vol. 7, n. 3, p. 43, 2018.
- S. Chiodini, M. Pertile, **R. Giubilato**, F. Salvioli, M. Barrera, P. Franceschetti e S. Debei, «Experimental evaluation of a camera rig extrinsic calibration method based on retro-reflective markers detection,» *Measurement*, vol. 140, pp. 47-55, 2019.

#### **Conference Proceedings – International**

- **R. Giubilato**, S. Chiodini, M. Pertile e S. Debei, «Scale Correct Monocular Visual Odometry Using a LiDAR Altimeter,» in 2018 IEEE/RSJ International Conference on Intelligent Robots and Systems (IROS), 2018
- **R. Giubilato**, S. Chiodini, M. Pertile e S. Debei, «An experimental comparison of ros-compatible stereo visual slam methods for planetary rovers,» in 2018 5th IEEE International Workshop on Metrology for AeroSpace (MetroAeroSpace), 2018
- **R. Giubilato**, S. Chiodini, M. Pertile e S. Debei, «Stereo visual odometry failure recovery using monocular techniques,» in 2017 IEEE International Workshop on Metrology for AeroSpace (MetroAeroSpace), 2017.
- S. Chiodini, **R. Giubilato**, M. Pertile e S. Debei, «Monocular visual odometry aided by a low resolution time of flight camera,» in 2017 IEEE International Workshop on Metrology for AeroSpace (MetroAeroSpace), 2017.
- S. Chiodini, M. Pertile, **R. Giubilato**, F. Salvioli, D. Bussi, M. Barrera, P. Franceschetti e S. Debei, «Rover Relative Localization Testing in Martian Relevant Environment,» in 2019 IEEE International Workshop on Metrology for AeroSpace (MetroAeroSpace), 2019.
- M. Pertile, S. Chiodini, **R. Giubilato** e S. Debei, «Calibration of extrinsic parameters of a hybrid vision system for navigation comprising a very low resolution Time-of-Flight camera,» in 2017 IEEE International Workshop on Metrology for AeroSpace (MetroAeroSpace), 2017.

### **Publications**



• M. Pertile, S. Chiodini, **R. Giubilato**, M. De Cecco e S. Debei, «Position Measurement and Uncertainty Analysis for the Shutter Mechanism Mounted on the Rosetta Mission,» in 2018 5th IEEE International Workshop on Metrology for AeroSpace (MetroAeroSpace), 2018.

#### **Conference Proceedings – National**

- **R. Giubilato**, S. Chiodini, M. Pertile e S. Debei, «Extrinsic Calibration of a Stereo Camera and 2D LiDAR Setup,» in *II Forum Internazionale delle Misure*, 2018
- S. Chiodini, M. Pertile, **R. Giubilato**, F. Salvioli, M. Barrera, D. Bussi, P. Franceschetti e S. Debei, «Uncertainty Evaluation of a Visual Odometry Algorithm for Martian Environments,» in *III Forum Internazionale delle Misure*, 2019.
- M. Pertile, M. Mazzuccato, G. Pastore, A. Valmorbida, S. Chiodini, **R. Giubilato**, S. Debei e E. Lorenzini, «Comparison of Vision System Approaches for Distance Measurement of a Tether Tip Mass During Deployment on High Eccentricity Orbit,» in *I Forum Internazionale delle Misure*, 2017
- S. Chiodini, **R. Giubilato**, M. Pertile e S. Debei, «Experimental Evaluation of a Monocular Visual Odometry System Aided by a Time of Flight Camera, Comparison with a Stereo System,» in *I Forum Internazionale delle Misure*, 2017.